SOUTHERN DIVISION

Dfl Roads Annual Report 2020/21

to

Armagh City, Banbridge & Craigavon Borough Council





Foreword

I have pleasure in submitting the 2020-2021 Annual Report on the work of Dfl Roads cross the Armagh City, Banbridge and Craigavon Borough Council Area.

This report deals with works completed across the Council area during 2019-2020 and sets out our initial proposals for schemes to be undertaken in 2020-2021. The opportunity is also taken to provide an update on the strategic roads schemes that are being taken forward which will benefit the Armagh City, Banbridge and Craigavon Borough Council area.

This has been an unprecedented year due to the impact of the Covid-19 pandemic. However I am pleased to advise that our contractors have been working hard again since May to complete the schemes that were stopped as a result of the imposition of restrictions and are now implementing our 2020/21 works programme.

Since 2013 the Department for Infrastructure's baseline Resource budget has been insufficient to meet its needs and we have relied on in-year funding to help deliver core services including public transport and winter gritting. This continues to be the case for 2020-21. In terms of Capital, the 2020-21 is similar to last year with almost 70% of this budget taken up with committed or priority projects, leaving insufficient budget to meet the Department's responsibilities as custodian of some £40 billion of public assets which includes the Water and Sewerage network as well as the Roads and Public Transport systems.

In the current year we are pleased to welcome a similar level of initial funding for Structural Maintenance when compared to last year with £75m allocated of which £10m has been set aside for a 'rural roads fund'. While this level of investment is welcome, it still falls far short of the £143 million required annually to maintain the road network in a reasonable condition.

On the Capital side, the A1 Junctions Phase 2 public inquiry has been concluded and the Department has now received the Inspector's Report and is considering its recommendations. The Armagh East and Armagh North and West Link schemes are being considered within the Department's forthcoming Regional Strategic Transportation Network Transport Plan.

Capital funding also influences our Structural Maintenance and Local Transport and Safety Measures programmes which in any year are based on available budgets. In 2020/21 additional funding is being made available for walking and cycling and safer routes to schools and this will enable the introduction of part-time 20mph speed limits at 7 locations across the Armagh, Banbridge and Craigavon Area.

The opening allocation for routine maintenance (Resource funding) is also similar to that for 2019-20 and I am pleased to report that the Minister has allocated sufficient funding to allow a full street lighting repair service for the entire financial year. While the operation of a limited service continues the funding that is available allows the Department to repair

defects greater than 50mm on all roads, including low trafficked rural roads, and undertake two cuts of grass on roadside verges between April and October.

Our Divisional email address, <u>dfiroads.southern@infrastructure-ni.gov.uk</u> or the Dfl Roads telephone number 0300 200 7899 can be used to raise local issues with the Department, or deal with matters that are not directly related to my report. In addition, I have included in the Report details of useful Dfl Roads contacts.

I would encourage Councillors to avail of the online fault reporting system on NI Direct. My operational staff are, of course, also available to assist with queries.

I hope that you find this report informative. The Department values constructive comment on all its activities and I, along with Section Engineers Desmond Blacker and Ciaran McKenna, look forward to meeting the Council.

Arnold Hamilton
Divisional Roads Manager (Acting)

Contents

| Foreword | 2 |
|---|----|
| Southern Division Senior Management Structure | 5 |
| About Southern Division | 6 |
| SECTION 1 STRATEGIC ROAD IMPROVEMENTS | 8 |
| 1.1 A1 Junctions Phase 2 | 9 |
| 1.2 A3 Armagh North & West Link | 11 |
| 1.3 A28 Armagh East Link | 11 |
| SECTION 2 NETWORK MAINTENANCE | 13 |
| 2.1 Completed Asphalt Resurfacing 2019/2020 | 16 |
| 2.2 Completed Bitumen Macadam Resurfacing 2019/2020 | 18 |
| 2.3 Completed Surface Dressing 2019/2020 | 20 |
| 2.4 Routine Maintenance 2019/2020 | 22 |
| 2.5 Proposed Asphalt Resurfacing 2020/21 | 24 |
| 2.6 Proposed Bitmac Resurfacing 2020/21 | 25 |
| 2.7 Surface Dressing Proposed 2020/2021 | 26 |
| 2.8 Structures & Lands | 27 |
| 2.9 Network Maintenance - Winter Service 2019/2020 | 32 |
| SECTION 3 NETWORK DEVELOPMENT | 33 |
| 3.1 Network Development Schemes Completed 2019/20 | 34 |
| 3.2 Network Development Schemes Proposed 2020/2021 | 40 |
| SECTION 4 NETWORK PLANNING & STREET LIGHTING | 43 |
| 4.1 Development Control | 44 |
| 4.2 Street Lighting | 50 |
| Dfl Roads Contact Details | 54 |

Southern Division Senior Management Structure



Arnold Hamilton Divisional Roads Manager (Acting)

DFI Roads wishes to build upon the good working relationships it has with Council Members and Officers. Details of the Senior Management Team are shown below, however, day to day matters should in the first instance be raised with the relevant Senior Engineers whose details are listed at the start of each section.



Liam McEvoy Strategic Road Improvements (SRI) Manager

Major works schemes (>£1.5M)



Stephen Duffy
Network Maintenance Manager
(Acting)

Maintenance of existing road network



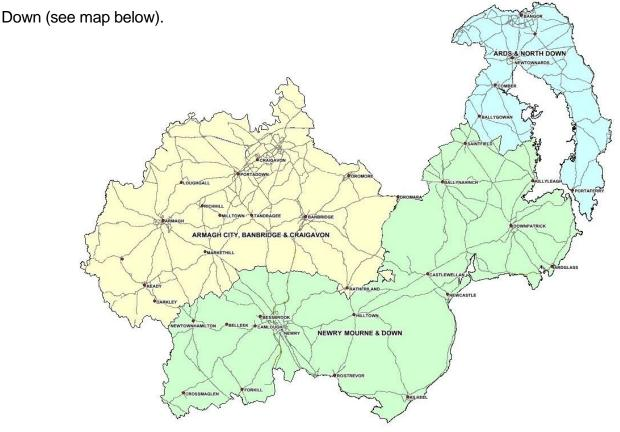
James Kelly Network Development Manager Improvements and minor works



Cyril (Sid) Stevenson
Network Planning Manager (Acting)
Development Control, Private Streets,
Local Development Plans and Street
Lighting

About Southern Division

Southern Division is one of four Client Divisions within Dfl Roads. It spans the local Council areas of: Armagh City, Banbridge and Craigavon; Newry Mourne and Down; and Ards and North



In Southern Division we are responsible for approximately 8000km of public road together with 1300 bridges, 250 sets of traffic lights, 81,000 streetlights and over 4000 illuminated signs and bollards. We carry out functions under the headings:-

Strategic Road Improvements - Road Improvement Schemes greater than £1.5Million on strategic road network;

Network Maintenance - Maintenance of existing network;

Network Development - Improvements to the existing network; and

Network Planning - Regulation of proposed additions to the network by developers.

Tel: 0300 200 7899 (24 hours a day)

E-mail: dfiroads.southern@infrastructure-ni.gov.uk

Website: www.infrastructure-ni.gov.uk

Dfl Roads
Southern Division HQ
Marlborough House
Central Way
CRAIGAVON
Co Armagh

Rural Roads Fund

As a result of the 2019/20 budget, the Department has been able to allocate £75m to Structural Maintenance across the four Roads Divisions. Of this £75m, £10m has been allocated to a rural roads fund specifically designed to address the roads which have been worst affected by recent under investment.

We will use this fund to carry out short lengths of resurfacing rather than repairing a large number of individual potholes in problem areas.

Section Engineers, and their staff, across the Division are identifying the worst affected locations for inclusion on our works programmes. This work will reduce the number of potholes across the network and help to prevent additional defects from forming.

Border Roads Funding

Structural Maintenance outturn in 2019-20 benefitted from the availability of Brexit Preparedness Funding. This funding, together with Divisional baseline funds, delivered an additional 2.86km of resurfacing at Castleblaney Road and Madden Road.

Report a Fault Service

One area of significant workload for DfI Roads staff is dealing with correspondence and, in particular, dealing with correspondence relating to individual defects. In such cases we are continuing to ask the public, and public representatives, to report defects through our "Report a Fault" service rather than through written correspondence.

Defects reported through the "Report a Fault" service are recorded directly onto our work planning system and helps to get the work processed more efficiently freeing up staff to focus on delivery of the work rather than responding to written correspondence.

You can report a fault on-line at the NI Direct Website

https://www.nidirect.gov.uk/information-and-services/travel-transport-and-roads/problems-roads-and-streets

SECTION 1 STRATEGIC ROAD IMPROVEMENTS

Strategic Road Improvements Manager: Liam McEvoy

Liam is supported by the following staff:



Brian McClelland
Strategic Road Improvements
Marlborough House
Central Way
Craigavon
BT641AD

Tel: 0300 200 7892

Southern.SRI@infrastructure-ni.gov.uk



Aloysius Loughran
Strategic Road Improvements
Marlborough House
Central Way
Craigavon
BT641AD

Tel: 0300 200 7892

Southern.SRI@infrastructure-ni.gov.uk

1.1 A1 Junctions Phase 2

This proposal, which is estimated to cost in the range of £65-75million, involves the construction of four grade separated junctions to facilitate the closing up of all openings in the central median and installation of a continuous central median safety barrier along a 25km stretch of the A1 dual carriageway between Hillsborough Roundabout and Loughbrickland, improving road safety for all road users on the A1.



The grade separated junctions will be located at;

- · Listullycurran Road,
- Gowdystown Road,
- Skeltons Road/Drumneath Road,
- Waringsford Road.
 In addition, the proposal includes
 the provision of a northbound on-

slip at Castlewellan Road at Banbridge, a link between the

existing underpass junction at Hillsborough Road, Dromore and Milebush Road and the closing of nine minor road junctions along this section of the A1. All other roads will then operate on a left in - left out basis. A number of Private Accesses onto the A1 are also proposed for closure.

The 'preferred option' has been developed to the stage where the Department published the Environmental Impact Assessment Report (EIAR) and draft Statutory Orders in March 2019. The draft Statutory Orders comprise a Notice of Intention to Make a Direction Order, a Notice of Intention to Make a Vesting Order and a Notice of Intention to Make a Stopping Up (of Private Accesses) Order. A 14 week public consultation period provided an opportunity for everyone to have their say and the Department invited the public to submit any views, comments or concerns on the scheme proposals. The consultation period on the EIAR and the draft Orders ended on 28 June 2019. Further to this consultation, the

Department convened a Public Inquiry into the scheme. The Inquiry ran from 11 to 13 March 2020. Some follow up site meetings post Public Inquiry were delayed due to the Covid19 pandemic. This has meant that the Inspector's report into the Public Inquiry was delayed and has only recently been received by the Department.

A strategy has been developed to implement incremental improvements in advance of the full proposal. This involves erecting sections of central median safety barrier and where possible, closing up existing median gaps which facilitate right turn manoeuvres.

The first such improvement involved the closure of the central median at Hillsborough to prevent the right turn movements for southbound traffic into Moira Road and the erection of a central safety barrier in the locality. These works were completed on site in March 2017. A second section of central median barrier was completed along the Banbridge bypass section of the A1 in March 2018 with a third phase of central median barrier installed in March 2019 involving 3 sections along the Dromore Bypass and close to Hillsborough. The Minister is committed to progressing the full A1 Junctions Phase 2 proposal subject to it clearing the statutory procedures.

Additional scheme information is available at: https://www.infrastructure-ni.gov.uk/articles/a1-junctions-phase-2-overview

1.2 A3 Armagh North & West Link

Whilst assessment of options for a preferred line and junction strategy based on the 'out of town' corridor linking the A3 Portadown Road to the A3 Monaghan Road had previously been pending confirmation of proposals for the Mullinure area Masterplan highlighted in the draft Armagh City Centre Masterplan 2030, the Armagh North & West Link is now being considered within the Department's forthcoming RSTNTP.

The Department is currently developing proposals for a new Regional Strategic Transport Network Transport Plan (RSTNTP) which will set out the priorities for future development of the main road and rail networks to 2035. The Armagh North & West Link Road project will be considered as part of this process. This Plan is still in development, but once a draft document is completed it will be issued for public consultation giving the opportunity to support or challenge the proposals being put forward.

1.3 A28 Armagh East Link

Following a Public Information event held in June 2014 the Preferred Corridor for the proposal was reviewed.

The review included consideration of a number of viable alternative options which were subject to a stage 2 assessment before a preferred option could be confirmed. The review and assessment of route options for the Armagh East Link Road was completed in August 2019 with the publication of the stage 2 Assessment Report. On the basis of updated environmental, economic and engineering assessments, the review has concluded that the route announced in 2014 remains the preferred route.

This preferred route encompasses a new link road on the east side of the city of Armagh. This connects the A3 Portadown Road and the A28 Markethill Road with the objective of improving road safety and relieving congestion in Armagh City Centre. The proposed scheme also includes a 3m wide shared use footway/cycleway which will help to make

sustainable travel options more accessible for the local community.

The future progression of this scheme will be dependent on the availability of capital budgets and informed by the new Regional Strategic Transportation Network Transport Plan (RSTNTP) currently being taken forward by the Department.

If the scheme were to receive a future approval to proceed, the next step would then be to provide a 'specimen design' which will be subject to comprehensive environmental, economic and engineering assessments. The formal statutory procedures would then follow with the publication of an Environmental Impact Assessment together with a Notice of Intention to make a Direction Order and a Notice of Intention to make a Vesting Order. A Public Inquiry may also be required in future should the scheme progress.

Additional scheme information is available at: https://www.infrastructure-ni.gov.uk/articles/a28-armagh-east-overview

SECTION 2 NETWORK MAINTENANCE

Network Maintenance Manager: Stephen Duffy (Acting)

Stephen is supported by the following staff;



Desmond Blacker Section Engineer

Armagh, Banbridge & Craigavon East Craigavon

Tel: **0300 200 7892**

ArmaghBanbridgeandCraigavonEast@infrastructure-ni.gov.uk



Ciarán McKenna Section Engineer Armagh, Banbridge & Craigavon West Ballinahonemore Armagh

Tel: **0300 200 7892**

ArmaghBanbridgeandCraigavonWest@infrastructure-ni.gov.uk



David Ewing [ED1] Senior Engineer

Structures, Maintenance Support and Lands Marlborough House

Tel: **0300 200 7892**

SouthernMaintenance@infrastructure-ni.gov.uk

Explanation of Maintenance Operations

Resurfacing and Strengthening

Roads generally fail by cracking and rutting. They usually do not fail suddenly, but gradually deteriorate due to the impact of traffic, age and weathering. Wear normally appears as either excessive permanent deformation of the whole or part of the carriageway structure, or is associated with the cracking of the bituminous layers.

Roads are normally designed for an operational life of 20 years. During this period and beyond, there is a need for the highway authority to intervene at times to either treat or replace the top layer of bituminous material known as the "surface course" or to provide additional depth to preserve the underlying structure of the road and extend its life.

Resurfacing is the application of a layer of this mixed material of 40mm minimum thickness. It strengthens the road, seals it against the ingress of water, and improves skidding resistance and riding quality.

Surface course Bitumen Macadam (Bitmac) has an expected life of 7-12 years which can be extended by subsequent surface dressing. Bitmac is a more flexible material than Asphalt and more suitable for the deformation and movement associated with weaker underlying ground conditions.

Asphalt resurfacing is more appropriate to heavily trafficked roads and junctions having a robust road base. It is more expensive and has a longer expected life of 15-20 years. Resurfacing of existing roads can usually be carried out on top of the existing surface (overlay) but where drainage or kerb levels or bridge heights are restricted the existing surface may need to be removed before the resurfacing takes place.

Surface Dressing

This process involves spraying a bitumen emulsion binder onto the existing road surface, followed by a layer of stone chippings, which is then rolled. This seals the road preventing ingress of water thus extending the life expectancy of the road and also helps to improve the skid resistance on the surface.

Micro Surfacing

This material is a cold applied bituminous material with a relatively fast setting time. It can be laid in two courses up to a total thickness of 20mm to allow limited surface re-shaping. Its main benefits, are that it can be laid quickly with minimal preparatory work thereby reducing traffic disruption. It is suitable for busy urban roads and the new surface can be trafficked within 15 to 20 minutes.

Minor Asphalt & Bitmac Resurfacing

This is the laying of bituminous materials on roads as one layer over shorter lengths to provide an improved surface.

Drainage Works

The quick and effective drainage of surface water from the carriageway contributes significantly to the safety of the road. Improvement works carried out include the upgrading of the existing drainage facilities to ensure effective dispersal of surface water and prevent as far as possible the occurrence of standing water or flooding of the road. In many cases the provision of new drainage facilities have to be undertaken including the installation of road gullies, pipes and man-holes leading to a suitable discharge point.

Grass Cutting

Grass cutting is carried out for road safety reasons rather than for amenity purposes. Previous grass cutting policy allowed for routine cutting of 1 swathe width (approximately 1.2m) twice a year in rural areas and five times a year in urban areas. However, due to financial constraints, the policy has been amended to allow for two cuts across both rural and urban areas, with the exception of sightlines which are re-cut as necessary.

Gully Cleaning

In 2020/21 as in the previous year, my Department currently aims to maintain the level of service and inspect and clean, where necessary, all gullies once annually.

15

Emergency Out of Office Hours Assistance

We have a call centre to deal with emergency calls outside normal office hours. Dfl personnel can be called upon to deal with road related emergencies such as

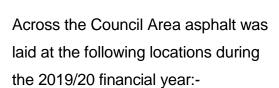
flooding, obstructions such as fallen trees, and when requested by emergency services, in clearing up after road traffic collisions.

Routine roads related matters are <u>not</u> dealt with by this service and should be raised with DfI offices during normal working hours.

The Emergency Out Of Hours telephone number remains the same as the daytime contact: 0300 200 7899

2.1 Completed Asphalt Resurfacing 2019/2020

Asphalt resurfacing is more appropriate to heavily trafficked roads and junctions. It can have a life expectancy of up to 20 years. During the past year we have carried out a range of complementary improvements to kerbing, drainage, and the like on asphalt schemes to enhance the value and quality of the work.





| Route No. | Road Name / Location | Area (m ²) |
|-----------|---|------------------------|
| | | |
| A50 | Gilford Road, Portadown | 2500 |
| A50 | Main Street, Gilford | 2300 |
| B12 | Aghalee Road, Aghagallon | 3550 |
| B12 | Cornakinngar Road, Lurgan | 3700 |
| B12 | Antrim Road/Lake Street, Lurgan (Covid-19 delayed scheme) | 4350 |
| A51 | Wall Road, Gilford | 2650 |
| A3 | Dobbin Road at Broomhill | 9200 |
| B3 | Tassagh Road, Keady | 10000 |

2.2 Completed Bitumen Macadam Resurfacing 2019/2020



This is a more flexible material than asphalt and is used on less busy roads. It is more suitable for the deformation and movement associated with weaker underlying ground conditions. As with asphalt resurfacing, we carried out a range of other improvements to add value to the work.

Across the Council area bitumen macadam was laid at the following locations during the 2019/20 financial year:-

| Route No | Road Name/Location | Area(m2) |
|----------|------------------------------|----------|
| B25 | Knockgorm Road, Banbridge | 8450 |
| C0328 | Banbridge Road, Kinallan | 7950 |
| C0010 | Brankinstown Road, Aghalee | 1200 |
| U1099 | Derrinraw Road, Portadown | 2400 |
| U4277 | Splitbog Road, Banbridge | 1550 |
| U4239 | Burnside Road, Banbridge | 3800 |
| U1351 | Ballyoran Park | 3300 |
| U4462 | Mount Charles, Banbridge | 1400 |
| U1362 | Parkmore, Craigavon | 2500 |
| U4462 | Moorfield, Banbridge | 1700 |
| U1369 | Killicomaine Park, Portadown | 1400 |
| C0157 | Clanrolla Road, Portadown | 7400 |
| U1361 | Seagoe Park, Portadown | 2350 |
| U1369 | Princess Way, Portadown | 3400 |
| B196 | Derrylee Road, Maghery | 2900 |
| | | |

Armagh City, Banbridge & Craigavon Borough Council Dfl Roads Report

| A26 | Banbridge Road, Waringstown | 10800 |
|-------|----------------------------------|-------|
| U1362 | Sisisky Lane | 1600 |
| B115 | Battleford Road | 15050 |
| B3 | Tassagh Road | 9900 |
| B132 | Madden Road EU exit funded | 12400 |
| B32 | Castleblaney Road EU exit funded | 6000 |
| C206 | Redrock Road | 13500 |
| C172 | Terryhoogan Road | 8800 |
| C167 | Derrycrew Road | 13200 |
| U7880 | Aughan Park | 1100 |
| U7882 | Old Road, Poyntzpass | 2450 |
| U7014 | Cavanacaw Road | 2550 |
| U8221 | Drumgaw Road | 2700 |
| U7754 | Bryandrum Road | 1800 |
| U7883 | Canal Bank Road | 7200 |
| C203 | Chalybeate Road | 7650 |
| B2 | B2 Mullahead Road | 2550 |

2.3 Completed Surface Dressing 2019/2020

Surface Dressing is a surface treatment used to seal roads to prevent the ingress of water and restore the surface texture of the carriageway.

Across the Council area surface dressing was laid at the following locations during the 2019/20 financial year:-

| Road Name | Road Name |
|---------------------------|-----------------------------|
| U4462 Kiln Lane | U4392 Moneygore Road |
| U4067 Valley Road | U4103 Knocknagore Road |
| C0322 Glen Road | U4103 Lisnasure Road |
| U4069 Skeltons Cut | U4258 Doyles Road |
| U1301 Laurelhill Road | U4311 Moss Road |
| C0349 Donaghcloney Road | U4309 Annaghbane Road |
| C0358 Hall Road | U4310 West Road |
| U4258 Lairds Road | U4293 Cassidys Road |
| U4256 Lakeview Road | U4272 Fourtowns School Road |
| B0007 Moneyslane Road | U4226 Aghaderg Road |
| U4367 Dicksons Hill | U4252 Brague Road |
| B0007 Dormer Road | U4224 Bannview Road |
| C0350 Loughbrickland Road | U4101 Ballymacanallen Road |
| U4167 Park Lane | C0352 Ballylough Road |
| U4168 Mullabrack Road | CO352 Point Road |
| U4139 Kernan Lough Road | U4095 Lenaderg Road |
| U4141 Kernan Road | C0353 Seapatrick Road |
| U4136 Drumhorc Road | U4093 Moorstown Road |
| U4135 Tullylish Road | U4094 Ballykelly Road |

| C0155 Knock Road | C0165 Derrykerran Road |
|--|--|
| C0163 Drumneven Road | |
| B77 Redlion Road, Loughgall | B111 Sandymount Rd, Loughgall |
| U7004 Drumcairn Road, Armagh | B78 Mowhan Road, Markethill |
| U7562 Off Summerisland Road, Ardress | B78 Cladymilltown Road, Markethill |
| U7653 Ballyloughan Road, Hamiltonsbawn | B114 Tannyoky Road, Poyntzpass |
| B31 Armagh Road, Newtownhamilton | B132 Madden Road, Keady |
| U8399 Dunlarg Road, Keady | U8385 Blue Hill, Keady |
| U7424 Lowtown Road, Armagh | U7533 Tullymore Road, Loughgall |
| C193 Doogary Road, Middletown | U7538 Off Richmount Road |
| U7564/U7561 Off Ardress West Road | U7418 Off Annacramph Road, Armagh |
| U7014 Old Newry Road, Armagh | U7014 Off Old Newry Road, Armagh |
| U7752 Off Tannaghmore Road, Markethill | U7743 Cabragh Rd, Tandragee |
| U7882 Old Road, Poyntzpass | U7759 Off Dunesmullan Road, Markethill |
| U8007 Drumatee Rd, Mullabrack | U7873 Glassdrumman Road, Poyntzpass |
| U8009 Off Newry Road, Mullabrack | U7896 Off Dunesmullan Road, Markethill |
| C193 Doogary Road, Middletown | U8017 Off Newry Road, Mullabrack |
| C175 Lisraw Road | U7544 Off Moy Road |

2.4 Routine Maintenance 2019/2020

Footway Maintenance Work

Resurfacing of footways was carried out at the following locations;

Highfield Road, Craigavon Bannview Heights, Banbridge

Seagoe Park, Portadown Rockview Close, Banbridge

Ballymoney Hill, Banbridge Pinely Estate, Banbridge

Princess Way, Portadown Moorefield, Banbridge

Mountcharles, Banbridge Kernan Park, Portadown

(Covid-19 delayed scheme)

Church St, Middletown Madden Rd

Ivy Pk, Middletown Tassagh Road

Riverdale Park, Madden Aughan Park, Poyntzpass

Annvale Gdns & Pk, Keady Old Road, Poyntzpass

Clady Road at Blackquarter Rd

Drainage Maintenance Works 2019/2020

Drainage maintenance works have been carried out on various roads throughout the year. The drainage system has been improved by roadside piping, gully installation and culvert replacement and has continued throughout the year as deemed necessary and as funding permitted.

General Maintenance

Normal maintenance activities such as patching, grass cutting, weed spraying, gully emptying and winter maintenance have been carried out as appropriate during the year.

Minor Asphalt & Bitmac Surfacing

This is the laying of bituminous materials on roads as one layer over shorter lengths

to provide an improved surface. Across the area, work was completed during the 2019/20 financial year on the following roads –

| Road No. | Road Name | Road No. | Road Name |
|-------------|--|----------|---------------------------------------|
| U1160 | Foy Lane, Portadown | U4032 | Caughys Road, Dromore |
| U1197 | Foy Lane | U1140 | Gallrock Road, Portadown |
| U4302 | Blue Hill Road, Banbridge | U1072 | Church Road, Ardmore |
| B196 | Clonmakate Road, Birches | U1371 | Chasewood Manor, Portadown |
| U1150 | Coleman Park, Derrymacash | C0322 | Closkelt Road, Dromore |
| U1044 | Foxgrove, Derrymacash | C0160 | Bannfoot Road, Charlestown |
| U4225 | Cascum Road, Banbridge | U1148 | Knockramer Park, Lurgan |
| U4227 | Reservoir Road, Banbridge | U4084 | Stramore Road, Gilford |
| U4114 | The Cut, Dromore | U4343 | Glenburn Road, Annaclone |
| U4102 | Parkstown Lane, Banbridge | U4371 | Glasker Road, Loughbrickland |
| U4037 | Lagangreen Road, Dromore | U4053 | Ballysallagh Road, Dromore |
| U4123 | Ardtangh Road, Dormer | U1197 | Farra Road, Portadown |
| U1072 | Off Church Road, Ardmore | U4224 | Springwell Road |
| U4319 | Glenhead Road | U1401 | Connor Park (Covid-19 delayed scheme) |
| U4485 | Lakeview Road | U8095 | Off Cladymilltown Rd |
| C171 | Ballyknock Road, Tandragee | U8101 | Ballylane Road |
| U8051 | Off Upper Lisdrumchor Rd, Glenanne | U8102 | Springhill Road |
| U8055/U8053 | Off Crunagh Road | U8092 | Lough Rd |
| U7788 | Moodage Rd at Glebe Hill, Tandragee | C187 | Teeraw Road |
| | Off Wee Shanecracken Road | U8061 | Seaboughan Road |

2.5 Proposed Asphalt Resurfacing 2020/21

It is proposed to strengthen the road foundation where necessary and improve the surface with asphalt on selected lengths of the roads listed below:-

| Route No | Road Name / Location |
|----------|--|
| A28 | Killylea Road, Armagh (Ballyhoy - Cormeen Road) |
| A51 | Marlacoo Road |
| B9 | Main Street, Donaghcloney |
| U1361 | Highfield Grove, Craigavon (Marlborough Retail Park) |
| A3 | Lake Road, Craigavon |
| C154 | Monbrief East at junction with Sugar Island |
| U4147 | Huntley Road, Banbridge |
| C358 | Lisnasure Road, Donaghcloney |

The following sites have been completed to date this year:

| Route No | Road Name / Location |
|----------|--|
| A29 | Lonsdale Road, Armagh |
| B78 | Loughgall Road at Ballybrannon Road junction |
| C179 | Ballybrannon Road at Drummanmore road junction |
| U8221 | Drumgaw Road – 2 Sections Cavanacaw Road junction and to Newtownhamilton Road junction |
| U7014 | Cavanacaw Road to junction with Drumgaw Road |
| C168/9 | Laurelvale Main Street and Mullavilly Road Laurelvale |

2.6 Proposed Bitmac Resurfacing 2020/21

It is proposed to strengthen the road foundation where necessary and improve the surface with bitmac on selected lengths of the roads listed below:-

Tudor Braes, Donaghcloney Magherana Park, Waringstown

Rathfriland Road, Annaclone Kiltarriff Park, Rathfriland

Edenordinary Road, Banbridge Aghalee Road, Lurgan

Regents Park, Lurgan Selshion Parade / Hatmore Park, Portadown

Tullynawood Road, Keady Mowhan Road, Markethill

Flush Road, Banbridge Derrylee Road, Maghery

The following schemes have been completed this year to date

Bessbrook Road, Markethill B3 Markethill Road Tandragee – Bells Cross Road

Derrycarib Road, Portadown Nursery Road, Armagh

Derryletieff Road, Portadown Doughery Road, Banbridge

Boghead Road, Aghalee Charlestown Road, Derrytrasna

Circular Road, Banbridge Closkelt Road, Ballyward

2.7 Surface Dressing Proposed 2020/2021

Roads which were patched, regulated or resurfaced over the past few years require sealing. Surface Dressing of the following roads has taken place during the summer months.

| Road No. | Road Name | Road No. | Road Name |
|----------|-------------------|---------------------------|-----------------------------------|
| U1316 | Knocknagore Road | C364 | Ballynabragget Road |
| U364 | Gowdystown Road | C352 | Lowtown Road |
| U4062 | Lisnaward Road | U4271 | Fourtown School Road |
| U4109 | Grovehill Road | U4092 | Drumnavaddy Road |
| B0003 | Aughnaskeagh Road | B0012 | Cornakinnegar Road, Lurgan |
| U4162 | Moybrick Road | U4352 | Uppertown Road |
| U4124 | Tanvalley Road | B0025 | Knockgorm Road |
| C347 | Diamond Road | B0002 | Drumnacanvey Road |
| C310 | Cranny Road | U1087 | Ennismore Road |
| U1247 | Ballynarry Road | U1094 | Derryvor Road |
| | | U1138 | Cherryville Road |
| U7401 | Jamesons Lane | U7863 | U7863 Browns Lane |
| U7631 | Killyruddan Road | U7783 | U7783 Acton Village to A27 |
| U8509 | Drumgoose Road | U7788 | Moodage Road |
| C187 | Teeraw Road | | |
| C179 | Drumilly Road | U7759/U 7768/U77 62 | off Wee Shanecracken Road |
| C179 | Ballybrannon Road | U8061 | Seaboughan Road |
| | | C0206 | Kilmacugh (Redrock Road) |
| U8712 | Kiltubrid Road | U7851 | Killycarn Road |
| U7006 | Cathedral Road | U8296 | Rock Road (off Armaghbrague Road) |
| U7015 | Rookford Road | C0191 | Derryhaw Road |
| | | | |

| U7117 | Mullyloughran Lane | U8281 | Granemore Road |
|-------|----------------------------------|-------|-------------------|
| U7168 | U71681 Ballynahonemore Road | U8371 | Kilfarn Road |
| U7001 | Mullinure Lane | U8724 | Dartan Ree Road |
| B131 | Cloghoge Road / Clare Village | U8722 | Chapel Hill |
| U7760 | Wee Shanecracken Road | U8295 | Rock Road |
| U7051 | Ballytyrone Road | B2 | Drumnacanvey Road |
| U4084 | Stramore Road | C0322 | Mountain Road |
| U4101 | Ballymacanallen Road | U4006 | Moss Road |
| C309 | Skeagh Road | | |

2.8 Structures & Lands

Highway Structures include bridges, sign gantries and retaining walls. All bridges must be capable of carrying 40 tonne vehicles and this requirement has led to the ongoing assessment of bridges in the area.

Structures Section manages the 1,278 bridges and culverts with a span of 1.8m and greater within the Division of which there are 632 of these structures in the Armagh City, Banbridge & Craigavon Borough Council Area. Smaller structures are managed by the local Dfl Section Offices.

Strengthening Schemes Completed 2019/2020

Structures Strengthening work completed within Armagh City, Banbridge and Craigavon Borough Council in 2019/20.

| Bridge Name | Bridge No. |
|--|------------|
| Seagoe Parapets upgrade | 40903 |
| Kernan Parapets upgrade | 40904 |
| Ballynamoney Bridge | 40948 |
| Sheetrim Road | 41978 |
| Cortynan Road Bridge Parapet Replacement | 41320 |
| West Street bridge repair | 40911 |

The proposed improvement works at Friary Road are currently being reviewed.

Maintenance Schemes Completed in 2019/2020

Structures Maintenance work completed within Armagh City, Banbridge & Craigavon Borough Council;

| Bridge Name Culvert wall damage Katesbridge Co Down | Bridge No. 40124 |
|--|-------------------------|
| Geehan's Bridge, Dromore Rd, Lurgan | 40208 |
| Civic Centre footbridge, Lakeview Road - resurfacing | 40954 |
| Kilmaine Footbridge over rail - repair | 40177 |
| Ballybay bridge | 40018 |
| Gilford Road wall | |
| Geddis Bridge, Wingwall repairs | 41548 |
| Thorneyford Bridge Blackskull | 40125 |
| Kesh Bridge repairs | 40127 |
| Kilvergan Road Bridge parapet repair | 40187 |
| Granemore Rd, Keady parapet repairs | 41064 |

| Gilford Bridge (Bridge Strike) | 40045 |
|-----------------------------------|-------|
| A50 Tullylish Road - Wall repair | |
| Monteith Road Annaclone | 40294 |
| Gilford Road, Terryhoogan, Scarva | 42062 |
| Newforge Road, Magheralin | 40215 |
| Archer's Bridge, Lisnaree Road | 41458 |
| Tynan Abbey Bridge | 41150 |

Vehicle Restraint Systems Upgrade Completed 2019/2020

Vehicle Restraint systems upgraded within Armagh City, Banbridge & Craigavon Borough Council included;

A29 Moy Road @ Lidl (inside 30mph limit)
A3 Carn ONSLIP removal of old VRS
U7008 Mullacreevie Park Armagh (additional works)

Strengthening Schemes Proposed 2020/2021

Structures Strengthening schemes planned within Armagh City, Banbridge and Craigavon Borough Council in 2020/21;

| Bridge Name | Bridge Number |
|-----------------------------------|---------------|
| Newforge Road, Magheralin | 40215 |
| Cranny Lane/Cranny Road Craigavon | 41767 |

All other bridges are inspected routinely. This generates an ongoing programme of strengthening/repairs to bridges and other structures.

Maintenance Schemes Proposed 2020/2021

Structures maintenance work proposed within Armagh City, Banbridge and Craigavon Borough Council in 2020/21;

| Bridge Name | Bridge Number |
|--|-----------------|
| Clare Bridge, Clare Glen (Ph 2) | 40301 |
| Gilford Bridge, Bridge Street, Gilford | 40045 |
| Mulligans Bridge, Dronehill Corbet | 40344 (delayed) |

Other maintenance schemes within the Armagh City, Banbridge & Craigavon Borough Council Area will be dependent on the available budget within the year. All bridges are inspected routinely which generates an ongoing programme of maintenance/repairs to bridges and other structures.

Proposed Vehicle Restraint Systems Upgrade 2020/21

This is an ongoing programme of work to replace substandard Vehicle Restraint Systems (VRS). Upgrade work proposed in 2020/21;

C502 Damhill Road, Magheralin (now complete)

Lands Section

The Dfl Lands Team manage the Divisions lands assets and are responsible for the acquisition of land required for road improvement schemes. The work also involves processing abandonments of land, disposal of land assets that are no longer required and dealing with a range of land queries.

Abandonments

Abandonments of public rights-of-way such as sections of adopted roads and footways are procedures separate from the planning process. These involve a public consultation exercise which informs Dfl Roads' decision.

| Location | Operative Date | Length/Area (SqM) |
|--|----------------|----------------------------------|
| Abandonment Orders | | |
| Centre Walk Footpath | 27 May 2019 | 107 m footpath |
| Cherry Footpath | 27 May 2019 | 60.2 m footpath |
| Lakeside Footpath | 27 May 2019 | 31.4 m footpath |
| Kilkinamurry Road/Katesbridge Road, Banbridge | 27 May 2019 | 663.3 sq m Road |
| Charlestown Road, Portadown | 31 July 2019 | 1364 sq m Road |
| Monaghan Road, Armagh | 7 October 2019 | 1664 sq m Road 1656 sq m Road |
| Tarry Lane, Lurgan | 7 January 2020 | 235.6 sq m Road |

Stopping-Up Orders

A1 Dromore By-Pass, Dromore & A1 Dromore Road, Hillsborough

| A1 Dromore By-Pass North West & South East | 7 October 2019 | 7 m Central Reservation |
|--|----------------|----------------------------|
| A1 Dromore Road, Hillsborough North West & South East | 7 October 2019 | 6 m Central Reservation |

2.9 Network Maintenance - Winter Service 2019/2020

The aim of winter service is to help, as far as possible, main road traffic to move safely and freely in wintry conditions by spreading salt at the most effective times. It is vital that we cover as much traffic as possible for the available budget and criteria have been devised to identify the roads that would provide the best cost benefits.

Within Southern Division, a fleet of 38 gritters and over 140 personnel were available, from mid-October 2019 to mid-April 2020, to salt approximately 1708 km of main roads. We aim to complete a salting action in just over 3 hours, which is an immense

logistical exercise. There was an average of 88 equivalent full salting actions this year over the 26 gritting routes at an approximate cost of £22,000 per action_with just over 13,014 tonnes of salt used. These figures do not include work carried out on the M1 and the A1 which are maintained by DBFO companies.



Because of the high costs involved, it

is essential that our engineers take informed decisions and they are assisted in this task by Met Office staff and the very latest technology. There are currently 21 DFI Roads maintained weather stations across Northern Ireland with an additional 4 stations maintained by the DBFO companies, and with further data provided from 10 sites in Southern Ireland.

Information on our salting activities continues to be relayed electronically to the broadcast media to ensure that the latest news on road conditions is available to motorists across Northern Ireland. Additional information, including our winter service leaflet, can be found on our website along with advice on driving in poor weather conditions.

SECTION 3 NETWORK DEVELOPMENT

Network Development Manager: James Kelly

James is supported in Armagh, Banbridge & Craigavon Borough Council by;



David McCullagh Senior Engineer Marlborough House Central Way CRAIGAVON BT64 1AD

Tel: Tel: 0300 200 7899

Email: tnindcraigavon@infrastructure-ni.gov.uk

3.1 Network Development Schemes Completed 2019/20

Minor Works Schemes Completed 2019/2020

Traffic Calming

Traffic/pedestrian islands have been provided at Ballyeden Meadows, Magheralin

Pedestrian and Cycling Measures Completed in 2019/20

Cycling Measures

 An Armagh cycling strategy has been completed to identify strategic cycle routes that would enhance the cycling infrastructure within the city.

Pedestrian Measures

- Lowered kerbs installed at Main Street Laurelvale
- Lowered kerbs installed at Banbrook Hill, Armagh






- Lowered kerbs installed at Legacorry Park, Richhill
- Lowered kerbs installed at Laurel Park, Laurelvale





- · Lowered kerbs installed at Coolmillish Park, Markethill
- Lowered kerbs and pedestrian guardrail installed at Windmill Hill, Armagh
- Guardrail installed at Woodview Park, Tandragee





- Lowered kerbs installed at Lagan Terrace, Donaghcloney
- Lowered kerbs installed at Highfield Road, Craigavon
- Lowered kerbs installed at Balteagh Road, Craigavon
- Lowered kerbs installed at Princeton Drive, Lurgan
- Lowered kerbs installed at Moy Road Roundabout, Portadown
- Lowered kerbs installed at Drumellan Park, Craigavon
- Lowered kerbs installed at Drumglass, Craigavon
- Lowered kerbs installed at Ballyhannon Road, Portadown
- Pedestrian guard rail at Lake Street, Lurgan
- · Lowered kerbs installed at Park view Rathfriland
- Lowered kerbs installed at Andersons Court Banbridge
- Lowered kerbs installed at Mossvale Road, Dromore
- Lowered kerbs installed at Brookfield Road, Banbridge

Speed Limits

Ardress Crossroads - 40mph

Traffic Management—Traffic Signs

- Additional signs to highlight one way system at Lower English Street / Bannbrook Hill, Armagh.
- Additional school signs at Ballymore Road, Tandragee



- Bend warning sign and chevron signs at Laurelvale Road, Laurelvale
- Junction warning sign at Moyrourkan Road, Tandragee



Blind summit warning signs at Marlacoo Road, Tandragee



- Junction warning signs at Derrynoose Road / Doohat Road, Armagh
- School warning signs at Drumhillary PS, Drumhillary Road, Armagh
- Horse warning signs at Keady Road and Chalybeate Road, Newtownhamilton
- Bend and humpback bridge warning signs at Collegelands Road, Moy
- Junction warning signs at Castleblayney Road, Armagh

- · Children crossing warning sign at Glen Road playground, Keady
- Junction warning sign at Tassagh Road, Keady
- 30mph sign at Mellifont Park, Armagh
- Road edge marker posts at Loughgall Road, Armagh
- Junction warning sign at Bessbrook Road, Armagh
- Road edge marker posts at Monaghan Road / Umgola Road, Armagh
- Unsuitable for Heavy Goods Vehicles advisory sign at Ballycullen Road, Moy



- Road edge marker posts at Ballybrannon Road, Armagh
- No Left Turn sign at Clonavon Avenue, Portadown
- Limited Waiting signs at Edward Street, Portadown
- Low bridge signs at Jinglers Bridge/The Cut, Banbridge
- Bend ahead sign and chevrons at Mays Corner, Rathfriland
- Golfer Crossing/ Road narrows at Ballykeel Road, Banbridge
- Bend right sign at Killysorrell Road, Dromore
- Bend right sign at Legananny Road / Fir Tree lane, Scarva
- New gateway signs 30mph at Lurgan Road, Gilford

Traffic Management—Carriageway Markings

- "KEEP CLEAR" marking at Weavers Court, Lurgan
- Yellow Box marking at junction of Silverwood Road / Kiln Lane, Lurgan
- "SLOW" Markings at Cranny Road, Bleary
- Double Yellow Lines at Seagoe Industrial Estate
- White Bar Marking at Southern Regional College, Lurgan Campus
- White Bar Marking at Filbin Crescent, Lurgan
- "NO ENTRY" Marking at Clonavon Avenue, Portadown

- White Bar Marking at William Street, Lurgan
- Double Yellow Lines at Bann Street, Portadown
- White Bar Marking at Thomas Street, Portadown
- "SLOW" Markings at Derrymore Road, Portadown
- "KEEP CLEAR" marking at Knockmenagh Park, Craigavon
- "KEEP CLEAR" marking at Brownstown Road / Oakleigh Park, Portadown
- White Bar Markings at Market Street, Tandragee
- "SLOW" Markings at Moyrourkan Road, Tandragee
- White Bar Marking at Fairgreen Road, Markethill
- "SLOW" Markings at Collegelands Road / Summer Island Road, Moy
- Hatched markings removed at Main Street, Charlemont
- Removal of parking bays and new bays and white bar markings at Main Street, Loughgall



- "SLOW" Markings at Red Lion Road, Loughgall
- "SLOW" Markings at Bessbrook Road, Armagh
- "SLOW" Markings at Tassagh Road, Keady
- "SLOW" Markings at Loughgall Road, Armagh
- Newry Road, Banbridge total refresh of all markings
- Scarva Road, Banbridge total refresh of all markings
- White Bar Marking entrance to 5 Brooke Gardens, Banbridge
- White Bar Marking entrance to 51 Iveagh Drive, Banbridge
- "SLOW" Markings at Connellystown Road, Dromore
- "SLOW" Markings at 83 Killysorrell Road, Dromore
- "SLOW" Markings x 2 on Glenloughan Road, Scarva
- White Bar Marking entrance to 7,8,9, and 10 Dunbarton Bungalows, Gilford

Traffic Management—Accessible Parking Bays

Applications for accessible parking bays have been assessed on an individual basis, as they are received. The following bays have been provided;

- 17 Cregagh Gardens, Armagh
- 6 Navan Street, Armagh



- Armagh City various locations
- Mandeville Mews, Craigavon two locations
- 29 Mourneview, Rathfriland.
- 3 Mourneview, Rathfriland
- 3 Seapatrick Avenue, Banbridge
- 25 Mountview Park, Banbridge
- 2 Bannview, Gilford
- 9 Hillside, Gilford
- 6 Hillside, Gilford
- 24 Moody Park, Scarva
- Andersons Court/Scarva Street, Banbridge
- Maryville Park, Banbridge
- 113 Brookfield Road, Banbridge
- 99 Castleview, Gilford
- Mill Street, Gilford x 3
- Dunbarton Street, Gilford
- 6A Downpatrick Street, Rathfriland

3.2 Network Development Schemes Proposed 2020/2021

Minor Works

Scarva Street / Downshire Road, Banbridge Junction Realignment and Signalisation

A scheme to improve traffic progression and pedestrian road safety by realigning the staggered junction and signalising the new junction. This scheme is in conjunction with the Council and subject to the necessary approvals was due to commence in the 2019/20 financial year. However, following discussions with the council to minimise future disruption and the on-going health situation, this will be re-programmed for later in the year, subject to available resources.

Collision Remedial

Loughbrickland Road / Lisnagade Road, Scarva Junction Realignment

A scheme to improve road safety by realigning the crossroads to provide a staggered junction is still being developed but its delivery will be subject to available resources. Some interim safety measures will be considered to increase awareness for road users in the vicinity of the junction.

Ardress Crossroads

A scheme to improve the safety on the Blackisland Road has been develop including road humps. After consultation the design has been revised and a fresh consultation on the revised design will take place before a scheme can progress.

Safe Routes to School

It is proposed to provide part-time 20mph speed limits at the following locations;

- Abercorn PS Banbridge
- Armagh Christian Brothers PS, Armagh
- Milltown PS, Banbridge
- Orchard County PS, Portadown
- Portadown College, Portadown
- Banbridge Academy & Edenderry PS, Banbridge
- Tandragee Junior High School, Tandragee

The Minister intends to roll out the 20mph scheme to more schools in the next financial year, the extent of which will be dependent on the funding allocated to her Department.

Pedestrian Measures and Cycling Measures

- A new PUFFIN crossing will be provided in Donaghcloney. This was due to start earlier this year but postponed due to the current health restrictions. We are now planning for this work to complete before the end of 2020.
- Footway on the Birches Road will hopefully complete this year subject to lands acquisition and availability of resources.
- Footway on the A3 Monaghan Road, Middletown is programmed for completion this financial year.

Accessible Parking Bays – General

Individual Accessible Parking bay applications will be assessed before the completion of the necessary legislative process. Successful applications are required to be notified in local newspapers offering the opportunity for the general public to submit their views.

Any objections must be fully considered before the application can progress to the legislative Stage. Because of the processes involved, approved applications are required to be grouped and processed in batches on two or maybe three occasions during the year.

Due to Covid 19 and the restrictions put in place, the assessments were postponed until the situation normalises. Following the lifting of the restrictions and the return to normal traffic movements these assessments will be carried out from September onwards to take into account schools also returning and the impact on parking.

Waiting Restrictions

Downpatrick Street (west side), Rathfriland

Traffic Management —Traffic Signs

Throughout the year, as assessments are completed, requirement for signs will be identified. To date the following signage has been identified.

- B10 Glebe Road, Annaclone Bend warning and junction to right
- Drumneath Road, Warning Triangle and distance marker
- Clare Crossroads, Two Give way advanced warning signs with distance plates
- Tesco Roundabout Rathfriland Road Banbridge, Refresh all signs
- Coolsallagh Cottages, Blackskull, Bend left sign with Slow marking
- Maryville, Banbridge handrail provision
- Rathfriland Road, Banbridge, Bend left and right signs with Slow markings
- Grove Road, Dormer, Bend left sign with slow markings
- Old Lurgan Road, Portadown, Pedestrian Guardrail

Traffic Management—Carriageway Markings

Throughout the year, as assessments are completed, requirement for carriageway markings will be identified. To date the following markings have been identified.

- B9 Moygannon Road / A26 Banbridge Road SLOW markings
- Primary Walk, Waringstown Double yellow lines
- A26 Tullyraine Road /Kidswell Road SLOW markings
- New Forge Road, Magheralin Lane markings
- Moyraverty Meadows Double Yellow lines
- Parkside, Portadown Double Yellow Lines
- A29 Keady Road, Newtownhamilton SLOW markings
- B78 Markethill Road SLOW markings
- Glebe Hill Road, Tandragee 30mph roundel
- Moyrourkan Rod, Markethill SLOW marking
- Seagoe Road, Portadown Double yellow lines
- Madden Road, Tandragee SLOW markings

SECTION 4 NETWORK PLANNING & STREET LIGHTING

Network Planning Manager: Cyril (Sid) Stevenson (Acting)

Sid is supported in Armagh, Banbridge & Craigavon Borough Council by the following



Thomas Kelly Senior Engineer

Development Control and Private Streets Marlborough House Central Way Craigavon BT641AD

Tel: 0300 2 00 7 892

Email: marlboroughdevelopmentcontrol@infrastructure-ni.gov.uk



Joseph O'Neill Senior Engineer (Acting)

Street Lighting Depot Carn Industrial Estate Portadown

Tel: **0300 2 00 7 892**

Email: streetlightingsouthern@infrastructure-ni.gov.uk

4.1 Development Control

Planning Applications

In carrying out their planning functions Councils have a duty to consult a range of statutory bodies. Dfl Roads on behalf of the Department for Infrastructure has entered into an agreement with each District Council to provide expert advice on roads and transportation related issues.

DfI Roads in its consideration of planning applications, takes into account aspects of development which could prejudice traffic progression and safety in terms of junction capacity, access arrangements, parking standards and provision, road width, radii, gradients, drainage and sight lines. A detailed Transport Assessment may be required for larger developments where potential traffic impact may extend to road junctions some distance from the development site and where infrastructure improvements are deemed necessary as mitigation.

In the case of housing developments, the Private Streets (NI) Order 1980 is applied if a planning application includes streets which are to become public and maintainable by the Department. Development Control/Private Streets Section determines the area to be adopted, arranges for the calculation of the bond amount, supervises construction of the streets and, following satisfactory completion by the developer completes the process for adoption into the public road network. Should the developer not complete the streets, DfI Roads can take appropriate enforcement action under the Private Streets Order to ensure satisfactory completion of street works funded by the bond.

Other associated Development Control work includes provision of input to Pre-Planning Enquires, presentation of evidence at Planning Appeals and the approval of accesses onto the public road under Article 80 of the Roads (NI) Order 1993. During the reporting period from 1 April 2019 to 31 March 2020 Development Control Section dealt with:-

| Planning Applications | 1052 |
|---|------|
| Planning Application Consultations | 1598 |
| Pre-Planning Consultations (39 PADS) | 42 |
| Planning Applications involving Private Streets Order | 81 |
| Planning Appeals | 0 |

Major Planning Applications included:

| LA08/2018/0868 | Housing Tandragee Road, Portadown |
|----------------|-----------------------------------|
| LA08/2018/0996 | Housing Mullinure Lane, Armagh |
| LA08/2017/1189 | Housing Newry Road, Banbridge |

ROADS (NI) ORDER 1993, ARTICLE 80

Article 80 applies to new vehicular accesses on to unclassified roads or agricultural accesses on to classified and unclassified roads. It covers proposals such as new driveway entrances and dropped kerbs and is used where planning permission is not required.

During the reporting period DfI Roads dealt with 41 Article 80 applications.

PRIVATE STREETS: ADOPTIONS

During the reporting period Private Streets Section has been successful in adopting a total of 62 private developments comprising 3988 metres of carriageway, 772 metres of footway and 370 metres of parking, into the publicly maintained road network.

These private developments include:

- Dartan Hall, Armagh stage 1
- Hillmount Manor, Laurelvale stages 1&2
- St Marys Terrace, Middletown, stage 1
- Haddens Terrace, Mountnorris, stage 1
- Tullymore Downs, Armagh, stage 1
- Rockfield Downs, Armagh, stage 2
- Moy Road, Armagh, stages 1&2
- Ballydown Heights, Banbridge, stage 1
- Rowanvale, Banbridge, stage 1
- Rockvale Hall, Kinallen stages 2 to 4
- Scarva Road Industrial Estate, stage 1
- Ballynaskeagh Rd, Banbridge stage 1
- Greenan Grove, Loughbrickland, stages 1&2
- Drumaran View, Banbridge, stages 2 to
- St Patricks Terrace, Banbridge, stage 1
- Quillyburn Manor, Dromore, stages 2 to
- Rockmount, Portadown, stage 1
- Keelmount Mews, Portadown, stage 1
- Clonmakate/ Cloncarrish Road, Portadown, stage 1&2
- Blacklion Park, Magheralin, stage
- Church View Lane, Portadown, stage 1
- Ashgrove Drive, Lurgan, stage
- Hazel Grove, Lurgan, stages 7&8
- Lilburn Hall, Lurgan, stages 2 to 4
- Drumcree Mews, Portadown, stage 1

- St Teresa Primary School, Lurgan, stage 1
- Lisnagrilly Hall, Portadown, stage 1
- Lake Road filling station, Craigavon, stage 1
- Charlestown Road, Portadown, stage 1
- Corcrain Park & Ride, Portadown, stage 1
- Drumnagoon Road, Craigavon, stages 1&2
- Bluestone Court, Craigavon, stage 1
- Lynden Gate, Portadown, stage 1
- Woodville Gate, Lurgan, stages 4&5
- Carrick Meadows, Lurgan, stage 1
- Bowens Lane, Lurgan, stage 7
- Derrymacash Road, Lurgan, stage 1
- Breagh Mews, Portadown, stage 1
- The Fairways, Portadown, stages 2&3
- Derrytrasna Lane, Lurgan, stage 1
- Kilmore Gate, Lurgan, stage 1
- Cedar Wood, Bleary, stage 1
- Strawhill, Donaghcloney, stage 1
- Drumford Meadows, Lurgan, stage 1
- Deerings/Ashford Grange, Lurgan, stage 1
- Moy Road, Portadown, stage1

The following private developments were brought to adoption standard through enforcement action during the reporting period.

- Kilmore Meadows, Kilmore Arm
- Derrytrasna Lane, Footpath Lurgan
- Cedar Wood and Lodge Bleary
- Derrymacash Road, Footpath Lurgan
- Scarva Rd Footpath Banbridge
- Baltylum Meadows Portadown
- Cambric Court Dromore
- Rowanvale Banbridge

PRIVATE STREETS: ENFORCEMENT

Private Streets Section continues to invoke enforcement proceedings against developers who fail in their responsibility to provide road bonds before commencement of work on site. This takes the form of a series of warning letters followed if necessary by enforcement action.

Private Streets Section continues to work with developers on backlog housing sites with the objective of having work completed to an adoptable standard. Where it becomes evident that a developer is either no longer trading or is incapable or unwilling to complete the work, DfI Roads will consider initiating enforcement action. This may result in the need for DfI Roads to complete the works and recover the costs from the road bond under Articles 13 and 15 of the Private Streets Order 1980.

DfI Roads is currently carrying out works on the following development sites through enforcement action:

- Abbey Manor Lurgan
- Killuney Meadows Armagh
- Barbrook Court Dromore
- Appleton Lodge Portadown

It is currently anticipated that enforcement action will be initiated during the 2020/21 reporting period in respect of:

- Breagh Rd Footpath Portadown
- Ballybay Mews Portadown.
- Strawberry Lane Killylea
- Ballyhannon Lodge Portadown

PRIVATE STREETS: PROPERTY CERTIFICATES

Private Streets Section coordinates the TransportNI response to Property Certificate Enquiries. 9349no. Property Certificate Enquiries were processed during the reporting period.

ABANDONMENTS

Abandonments of public rights-of-way such as sections of adopted roads and footways are procedures separate from the planning process. These involve a public consultation exercise which informs Dfl Roads' decision to approve or reject any application.

4.2 Street Lighting

The total number of lights in Southern Division is approximately 89,000 of which approximately 36,000 (40%) are within the Armagh City, Banbridge & Craigavon Borough Council area.

Minor Works/Upgrading Schemes

Work has been completed or is nearing completion on the following schemes

| Location | Town/Townland | Quantity |
|-----------------------|---------------|----------|
| Lough Road Roundabout | Lurgan | 30 |
| Carn Road Roundabout | Portadown | 32 |
| Lurgan Tarry | Lurgan | 32 |
| Lime Grove | Lurgan | 41 |
| Queen Street | Lurgan | 10 |
| Banbridge Road | Lurgan | 5 |
| Meadowbrook | Craigavon | 31 |
| Kernan Grove | Portadown | 22 |
| Whyte Acres | Banbridge | 17 |
| Iveagh Drive | Banbridge | 35 |
| Dukes Grove | Armagh | 13 |
| Dobbin Hill | Armagh | 12 |
| Lonsdale Road | Armagh | 20 |
| Garrison Place | Charlemount | 25 |
| The Oaks | Derryhale | 19 |
| Brompton Park | Derryhale | 5 |

Street Lighting Maintenance

Since April 2015, DfI Roads only repair those defective street lights reported by the public or their representatives. In order to facilitate this process, reports of defective lights can now be made directly on line via the NIDirect website at the web address: https://www.nidirect.gov.uk/services/report-street-light-fault

Reports made via this web page automatically generate a works order to the appropriate contractor to have the defect repaired.

Reports can also be made by telephone at 0300 200 7899.

Priority is given to emergency defects i.e. those defects posing a direct structural or electrical hazard, then to groups of lights out, groups of lights burning continuously and finally to individual lights out.

Repair of faults to streetlights

Our response times are:-

Emergency, respond to an RTC within an hour and a half to site (1.5hrs) where a street lighting column has been damaged. This is only to make safe and protect the public from danger to exposure of live cables or the column falling down.

Urgent, respond within twenty four hours (24hrs). This is to reinstate a knockdown of a column possibly at a critical junction.

Normal lamp maintenance within five days (5 days).

Where resources permit, external contractors are employed to assist our in-house engineers with maintenance.

It is not always possible to fulfil the 5 day response. This can be down to a combination of factors. The amount of outages on the system, cable faults on the cable network or staff shortages. We also try to ensure that at least 95% of street lights are recorded as working on the LMS at any time, subject to budget being available.

The LED retro fit programme is continuing across the division. The intention is to reduce energy and maintenance costs by replacing old SOX and SON Lanterns. These are expensive to maintain and the ability to replace parts is diminishing as the production of these parts are being run down.

We have achieved our target of replacing 4500 SON and SOX lanterns with LED lanterns across the division.

Proposed Upgrading Schemes.

| Location | Town/Townland | Type of Scheme |
|------------------------------|---------------|----------------|
| Hawthorne Drive | Portadown | Replacement |
| Chinauley Park | Banbridge | Replacement |
| Harberton Park | Banbridge | Replacement |
| Glenbrae | Banbridge | Replacement |
| Bignian View Park | Dromore | Replacement |
| Scarva Street | Banbridge | Replacement |
| William Street | Donaghcloney | Replacement |
| Richmond Heights | Banbridge | Replacement |
| Gilpin Park | Dollingstown | Replacement |
| Woodford Park | Lurgan | Replacement |
| Drumbeg Phase 1 | Craigavon | Replacement |
| The Green | Portadown | Replacement |
| Garvaghy Road Phase 1 | Portadown | Replacement |
| Obre Ave | Portadown | Replacement |
| Lakeview Road | Craigavon | Replacement |
| Lismara | Craigavon | Replacement |
| Charles Street Phase 1 | Portadown | Replacement |
| Shillington Bridge/Mill Hill | Portadown | Replacement |
| Ardmore Link | Armagh | Replacement |
| Markethill Road | Armagh | Replacement |
| Main St | Hamiltonbawn | Replacement |

Armagh City, Banbridge & Craigavon Borough Council Dfl Roads Report

Railway Crescent Keady Replacement Annvale Gardens Keady Replacement **Nursery Road** Armagh Replacement Brentwood Park Richhill Replacement **Newry Street** Replacement Markethill Friary Road Phase 1 Armagh Replacement Castle Gardens Richhill Replacement

Dfl Roads Contact Details

Armagh City, Banbridge & Craigavon Borough Council area

<u>REPORT A FAULT</u> - (eg, street lights, pot holes, blocked gullies, etc) <u>https://www.nidirect.gov.uk/information-and-services/travel-transport-and-roads/problems-roads-and-streets</u>

MAINTENANCE – We have two section offices covering the Borough, one in Armagh and one in Craigavon

Armagh Section Engineer: Ciaran McKenna

ArmaghBanbridgeandCraigavonWest@infrastructure-ni.gov.uk

Banbridge & Craigavon Section Engineer: Desmond Blacker

<u>ArmaghBanbridgeandCraigavonEast@infrastructure-ni.gov.uk</u>

TRAFFIC – All areas **Senior Engineer: David McCullagh**

tnindcraigavon@infrastructure-ni.gov.uk

GENERAL – All other queries dfiroads.southern@infrastructure-ni.gov.uk

<u>STREET LIGHTING</u> – All areas <u>streetlightingsouthern@infrastructure-ni.gov.uk</u>

OFFICE HOURS AND OUT OF HOURS EMERGENCIES - Tel: 0300 200 7899

<u>DFI ROADS WEBSITE</u> <u>https://www.infrastructure-ni.gov.uk/</u>

TRAFFICWATCH WEBSITE www.trafficwatchni.com

FLOODLINE

The Flooding Incident Line is available 24 hours a day, every day. You can report flooding problems on roads or burst water mains and blocked drains.

Telephone: 0300 2000 100